

ASSEMBLY CONSTITUENCY MAP





39 - REMUNA (SC)





(AS PER DELIMITATION COMMISSION'S ORDER Dt. 15-12-2006)





BALASORE DISTRICT, ORISSA

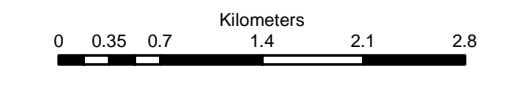


1 REMUNA BLOCK
2 BALASORE BLOCK (PART)

-  BLOCK H.Q.
-  MUNICIPALITY / NAC
-  FOREST
-  RIVER / RESERVOIR

-  ASSEMBLY BOUNDARY
-  BLOCK BOUNDARY
-  G.P. BOUNDARY
-  VILLAGE BOUNDARY

-  NATIONAL HIGHWAY
-  MAJOR ROADS
-  OTHER ROADS
-  RAILWAY



Sponsored by
CHIEF ELECTORAL OFFICER
Orissa, Bhubaneswar

Orissa Remote Sensing Application Centre
Dept. of Science and Technology
Govt. of Orissa, Bhubaneswar